

Engineering Division Permitting Guidelines Covers minor encroachments, wells / boreholes, fire flow tests, wide loads

How to apply for an **Encroachment Permit**

Send an encroachment permit application, available on page 5, and a site plan to encroachmentpermits@Oxnard.org. Applicants must also complete and submit a temporary traffic control checklist, available on page 22. Please be sure to review and follow any instructions from the traffic division's guidelines and general notes on pages 23-28. Applications may also be submitted in person at 214 S C St. during open counter hours. Please call (805) 385-7925 for current counter hours.

How to apply for a Well / Borehole Permit

Send a well / borehole application and completed checklist, available on pages 20 and 21, to encroachmentpermits@oxnard.org. Review the well / borehole checklist for additional requirements. Applications may also be submitted in person at 214 S C St. during open counter hours. Please call (805) 385-7925 for current counter hours.

How to apply for a **Fireflow Permit** and log the results

Send an <u>encroachment permit application</u>, available on page 5, and site plan to <u>encroachmentpermits@Oxnard.org</u>. Site plan requirements, sample documents, and related information can be located on pages 14-19.

Applications may also be submitted in person at 214 S C St. during open counter hours. Please call (805) 385-7925 for current counter hours.

How to apply for a Transportation / Wide Load Permit

Please send a transportation / wide load permit application, available on page 6, to encroachmentpermits@Oxnard.org. Approved truck routes must be used to the furthest extent possible. The approved truck route map is on page 7. A staff member will respond by sending an Adobe Sign message with a credit card authorization form, an invoice, and the approved permit. Single trips cost \$15.75. Annuals are \$78.75. Annuals are restricted to the following parameters:

- Legal weight
- Length shall be 60' or less
- Width is 12' or less
- Height is 15' or less

Applications may also be submitted in person at 214 S C St. during open counter hours. Please call (805) 385-7925 for current counter hours.



Traffic approvals

Please complete a temporary traffic control checklist, available on page 22.

If you are required to respond 'No' on all checklist items, please send your checklist, along with the related TA sheet from the most recent version of the MUTCD or the CATTCH manual, to encroachmentpermits@Oxnard.org, along with your completed encroachment permit application and site plan.

If you are required to respond 'Yes' on any checklist items please follow the instructions provided in the temporary traffic control guidelines on pages 23-28.

Insurance Requirements

The City requires specific language and coverage amounts for work in the public right of way. Insurance requirements are outlined on pages 8-13. If your insurance has not been vetted in the last year, please submit your certificate of insurance to insurance@oxnard.org. The permittee and any contractors or subs must have their insurance reviewed and approved prior to permit issuance.

Licensing Requirements

If you do not have a business license or it is expired, please contact business licensing at ctlicensing@oxnard.org / (805) 385-7817 regarding current business licensing requirements.

The permittee and any subs will need a valid city business license at the time of permit issuance.

Payments

Payments can be made in person or electronically.

In person - Payments can be made at 214 S C St during open counter hours. Check in at the customer service counter and you will be routed accordingly. Please call (805) 385-7925 for current counter hours.

Electronic payments - Payments can be made using Adobe Sign. An invoice and credit card authorization form will be sent to you via Adobe Sign. Once completed, the credit card authorization form will be forwarded to our cashiers for processing. This process can take a few hours. A receipt will be provided when the permit is issued.



Permit Issuance

Permit issuance can be completed in person or electronically.

In person - Permits can be pulled in person at 214 S C St. Check in at the customer service counter and you will be routed accordingly. In person permit issuance is available during open counter hours. Please call (805) 385-7925 for current counter hours.

Electronic permit issuance - Once any outstanding balances have been paid, the permit, approved documents, and a receipt will be sent via Adobe Sign. The applicant is responsible for signing and downloading their permit, approved documents, and receipts. A hard copy will not be provided.

<u>A letter of authorization may be required at the time of permit issuance.</u> This typically occurs when a consultant is pulling a permit for a contractor. The letter should be on company letterhead and must come from the permittee. It should list the person or persons authorized to sign for the permit. If you have any questions about this requirement please send them to staff at encroachmentpermits@Oxnard.org.

Notes about site plans:

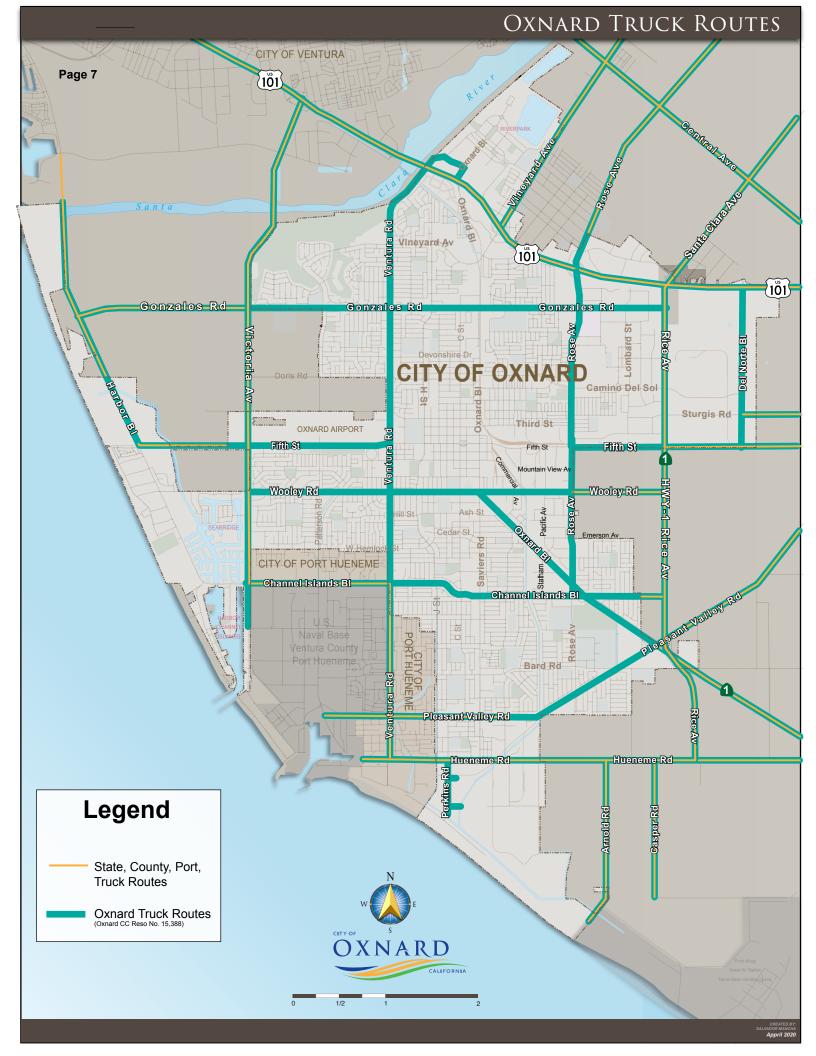
- 1. Label property lines, including dimensions.
- 2. Label right of way, including dimensions.
- 3. Show lanes, lane width, medians, and street width in the work zone.
- 4. Show sidewalks and parkways, including dimensions.
- 5. Add note that permit is for work in the right of way only and any required permits for work on private property will be obtained prior to commencing work, if applicable.
- 6. Add note that all work will be performed in accordance with applicable City of Oxnard standards.
- 7. Show all existing infrastructure in the vicinity of your work zone, including storm drains, trees, utility poles, and fire hydrants.
- 8. Drawing must be to scale
- 9. Attach all applicable City of Oxnard plates. Plates can be found at https://www.oxnard.org/city-department/development-services/standard-plates-and-design-criteri a/
- 10. Show limits of any proposed excavation
- 11. Single line drawings required.
- 12. Aerial photographs are only acceptable for electronic submittals.



City of Oxnard - Encroachment permit application Date: ____

Permittee :	Permittee ;	phone number:
Permittee address:		
Permittee email address:		
Contractor	Contractor	phone number:
Contractor address:		•
Contractor email address:		
Octinia de Cinana de Cinan		
Sub-contractor:	Sub-contra	actor phone number:
Sub-contractor address:		
Sub-contractor address:		
be performing work related to this permi	t request. Continue on a vee a valid, City of Oxnard	and phone number of all contractors that wi separate page, if necessary. All permittees, d business license and insurance that has been ery time insurance is renewed.
Location:		
Scope:		
Excavation required: Yes No . If e	excavation is required, wi	ll it exceed 100 sq ft.? Yes No .
	and hereby authorizes the	ated and as indicated on the attached work city of Oxnard to enter this information in
employees from any loss, cost or expense	attendant to or arising or REES TO NOTIFY THE	we harmless the City of Oxnard, its officers and of the performance of the work under this CITY AT LEAST 24 HOURS IN ADVANCE THEIR PERMIT CARD.
	tment to adhere to the Ci	al information provided with this request is ty of Oxnard's policies and procedures durin
Print applicant name	and title	 Signature

Page 6				OXN					· .										
IN COMPLIAN	CE WITH	TRANSI	QUEST	AND SU	BJECT	TO ALL	OF THI	E TERMS	<u>,</u>	PERM	IIT VAL	ID BET\	VEEN	Т	PERMIT	Γ#			
PERMISSION TRANSPOR	IS HEREB				LOWA	AND THE	ATTAC	HIVIENTS	AM/_/_										
ADDRESS									AI	ND SUNS	PM SET	/_	/						
CITY / STATE	E	_							M	OVING	AUTHOR		ES NO	. 1					
PHONE					HCD.					ATURDAY UNDAY	,								
		_			NO.				SI	UNSET TO	O SUNRIS	Ε			AUTHOR	IZED AG	ENCY RE	PRESENTATIVE	
☐ HAUL	LOAD OF	REQUIPME	ENTAN	ID MODE	L NO.									'	ELECOPII	ED PERMI	TS NOT VAI	LID WITHOUT SEAL	
☐ DRIVE																			
☐ TOW																			
TYPE VEHIC	CLE																		
KING PIN TO COMB. VEHICLE LENGTH							S	ENDING	STATIO	ON RECI	EIVING STATION								
	DED DI	MENSIO	NS DI		NT TI	HAN OR	WEI	GHTS I			THOS	E SHC	WN B			A TOM	UTHOF	RIZED	
MAX HEIGHT:				MAX WIDTH	ł:				MA OV		ENGTH:	:			MAX OVERHA	NG:			
AXLE NUMB	ER	1		2		3		4			5	(3		7		8	9	
NUMBER TII	RES	V/////				<u> </u>		L										V	
AXLE SPACI	ING																		
AXLE WIDTH	Н																_		
WEIGHT																			
ORIGIN								DESTINA	TION								TRIPS		
AUTHORIZED	PROADS /	STREETS	/ HIGH	WAYS	*=	OTHER A	GENCY	/ PERMIT	(S) REC	QUIRED			_	7 8	OT TO 1 :30-9:30 :3:30-6	MOVE B D AM, 1 :30 PM.	ETWEEN 1:30 AM	GREES: THE HOURS OF 1-1:00 PM, ON JOB SITE	
			_											Ā	TO NOTIFY THE FOLLOWING AGENCIES AT LEAST ONE WORKING DAY IN ADVANCE OF THE MOVE IF:				
																	E 385-	DS 12 FEET: 7600	
☐ PILOT CAR REQUIRED ☐ 2 PILOT CARS REQUIRED ☐ NONE REQUIRED									LOADED HEIGHT EXCEEDS 17 FEET: OXNARD TRAFFIC ENGINEER 385-7872 SOUTHERN CALIF. EDISON 654-7444 VERIZON TELEPHONE 388-2260 TIME WARNER CABLE 477-4436										
								-			ACHMEN								
											\dashv								
							_				· _			_					
☐ CASH			Т																
CHARG		E:																	
EXEMPT \$									<u> </u>										





INSURANCE REQUIREMENTS FOR PERMITS

(WITH AUTOMOBILE LIABILITY AND WORKERS' COMPENSATION REQUIREMENT)

CHECKLIST

 Commercial General Liability Insurance
 Additional Insured endorsement for General Liability
 Business Automobile Liability Insurance
 Additional Insured endorsement for Auto Liability
 Workers' Compensation Insurance
 Waiver of all rights of subrogation for Workers' Comp
 Primary and not contributing endorsement for all coverages
*** Above mentioned is only a brief outline of the insurance requirements, please see page 2 for full details.

CITY OF OXNARD RISK MANAGEMENT 300 WEST THIRD STREET OXNARD, CA 93030

PH: (805) 385-7590

EM: <u>insurance@oxnard.org</u>

INSURANCE REQUIREMENTS FOR PERMITS (WITH AUTOMOBILE LIABILITY AND WORKERS' COMPENSATION REQUIREMENT)

- 1. Permittee shall obtain and maintain during the performance of any activities under this Permit the following insurance against claims for injuries to persons or damages to property which may arise from or in connection with the performance of activities by Permittee, its agents, representatives, or employees.
- a. **Commercial General Liability Insurance**, including Contractual Liability, in an amount not less than \$1,000,000 combined single limit for bodily injury and property damage for each claimant for general liability with coverage equivalent to Insurance Services Office Commercial General Liability Coverage (Occurrence Form CG 0001). If a general aggregate limit is used, that limit shall apply separately to the project or shall be twice the occurrence amount;
- b. Business Automobile Liability Insurance in an amount not less than \$1,000,000 combined single limit for bodily injury and property damage for each claimant for automobile liability with coverage equivalent to Insurance Services Office Automobile Liability Coverage (Occurrence Form CA0001) covering Code No. 1, "any auto;"
- c. Workers' Compensation Insurance in compliance with the laws of the State of California, and Employer's Liability Insurance in an amount not less than \$1,000,000 per claimant. Additionally, the workers' compensation policy shall include a waiver of all rights of subrogation which the insurer may have against the City.
- 2. Permittee shall, prior to performance of any services, file with the Risk Manager certificates of insurance with original endorsements effecting coverage required by this Exhibit INS-P. The certificates and endorsements for each insurance policy are to be signed by a person authorized by that insurer to bind coverage on its behalf. The certificates and endorsements are to be on the attached forms or on other forms approved by the Risk Manager. All certificates and endorsements are to be received and approved by the Risk Manager before work commences. City reserves the right to require complete certified copies of all required insurance policies at any time.

The certificates of insurance and endorsements shall be sent via email to insurance@oxnard.org

CERTIFICATE HOLDER: City of Oxnard

Risk Manager 300 West Third Street Oxnard, CA 93030 ***A waiver may be provided to permitees who have no employees or do not and will not use any vehicles in, its business with the City of Oxnard.

- 3. Permittee agrees that all insurance coverages shall be provided by a California admitted insurance carrier with an A.M. Best rating of A:VII or better and shall be endorsed to state that coverage may not be suspended, voided, canceled by either party, or reduced in coverage or limits without 30 days' prior written notice to the Risk Manager. The Risk Manager shall not approve or accept any endorsement if the endorsement contains "best effort" modifiers or if the insurer is relieved from the responsibility to give such notice.
- 4. Permittee agrees that the Commercial General Liability and Business Automobile Liability Insurance policies shall be endorsed to name City of Oxnard, its City Council, officers, employees and volunteers as additional insureds as respects: liability arising out of activities performed by or on behalf of permittee; products and completed operations of permittee; premises owned, occupied or used by permittee; or automobiles owned, leased, hired or borrowed by permittee.

 The coverage shall contain no special limitations on the scope of protection afforded to City, its City Council, officers, employees and volunteers. The General Liability Special Endorsement Form and Automobile Liability Special Endorsement Form attached to this Exhibit INS-P or substitute forms containing the same information and acceptable to the Risk Manager shall be used to provide the endorsements (ISO form CG 2010 11/85 or if not available, CG 2010 with an edition date prior to 01/94 and CG 2037).
- 5. The **coverages** provided to City **shall be primary and not contributing** to or in excess of any existing City insurance coverages (**this must be endorsed**). Any failure to comply with reporting provisions of the policies shall not affect coverage provided to City, its City Council, officers, employees and volunteers. The insurance shall apply separately to each insured against whom claim is made or suit is brought, except with respect to the limits of the insurer's liability.
- 6. Any deductibles or self-insured retentions must be declared to and approved by the Risk Manager. At the option of the Risk Manager, either the insurer shall reduce or eliminate such deductibles or self-insured retentions as respects City, its City Council, officers, employees and volunteers, or the permittee shall procure a bond guaranteeing payment of losses and related investigations, claim administration and defense expenses.

INSTRUCTION FOR SUBMITTING INSURANCE CERTIFICATES AND ENDORSEMENT FORMS

Certificates of Insurance

The sample accord form on the following page is provided to facilitate your preparation and submission of certificates of insurance. You may use this or any industry form that shows coverage as broad as that shown on the attached sample. Please note the certificate holder address must be as shown on the attached sample accord form with the contract number and insurance exhibit identification information completed. Improperly addressed certificates may delay the contract start-up date because the City's practice is to return unidentifiable insurance certificates to the insured for clarification as to the contract number. Cancellation provisions must be endorsed to the policy. Modifying the certificate does not change coverage or obligate the carrier to provide notice of cancellation.

Endorsement Forms

Original endorsements are required for commercial general liability and business automobile liability insurance policies and must be attached to the applicable certificate of insurance. City preference is that you use the endorsement forms which are attached. Substitute forms will be accepted, however, as long as they include provisions comparable to the attached.

INS-P.doc

ACORD CERTIFICATE OF INSURANCE

ISSUE DATE (MM/DD/YY)

PRODUCER	THIS CERTIFICATE IS ISSUED AS A MATTER OF INFORMATION ONLY AND CONFERS NO RIGHTS UPON THE CERTIFICATE HOLDER. THIS CERTIFICATE DOES NOT AMEND, EXTEND OR ALTER THE COVERAGE AFFORDED BY THE POLICIES BELOW.
CODESUB-CODE	COMPANIES AFFORDING INSURANCE COVERAGE
INSURED	COMPANY LETTER ASPECIFY COMPANY NAMES IN THIS SPACE
	COMPANY LETTER B

COVERAGES

THIS IS TO CERTIFY THAT THE POLICIES OF INSURANCE LISTED BELOW HAVE BEEN ISSUED TO THE INSURED NAMED ABOVE FOR THE POLICY PERIOD INDICATED, NOTWITHSTANDING ANY REQUIREMENT, TERM OR CONDITION OF ANY CONTRACT OR OTHER DOCUMENT WITH RESPECT TO WHICH THIS CERTIFICATE MAY BE ISSUED OR MAY PERTAIN, THE INSURANCE AFFORDED BY THE POLICIES DESCRIBED HEREIN IS SUBJECT TO ALL THE TERMS, EXCLUSIONS AND CONDITIONS OF SUCH POLICIES. LIMITS SHOWN MAY HAVE BEEN REDUCED BY PAID CLAIMS.

CO LTR	TYPE OF INSURANCE	POLICY NUMBER	POLICY EFFECTIVE DATE (MM/DD/YY)	POLICY EXPIRATION DATE (MM/DD/YY)	LIMITS	
A	GENERAL LIABILITY [x] COMMERCIAL GENERAL LIABILITY [] CLAIMS MADE [x] OCCUR. [x] OWNER'S & CONTRACTOR'S PROT.				GENERAL AGGREGATE PRODUCTS COMP/OP AGG. PERSONAL & ADV. INJURY EACH OCCURRENCE FIRE DAMAGE (Any one fire) MED. EXPENSE (Any one person	\$1,000,000 \$1,000,000 \$1,000,000 \$1,000,000 \$
A	AUTOMOBILE LIABILITY [X] ANY AUTO ALL OWNED AUTOS SCHEDULED AUTOS HIRED AUTOS NON-OWNED AUTOS GARAGE LIABILITY				COMBINED SINGLE LIMIT BODILY INJURY (Per person) BODILY INJURY (Per accident) PROPERTY DAMAGE	\$1,000,000 \$ \$ \$
A	EXCESS LIABILITY UMBRELLA FORM OTHER THAN UMBRELLA FORM				EACH OCCURRENCE AGGREGATE	\$ \$
A	WORKERS' COMPENSATION AND EMPLOYERS' LIABILITY				STATUTORY LIMITS EACH ACCIDENT DISEASE-POLICY LIMIT DISEASE-EACH EMPLOYEE	\$1,000,000 \$1,000,000 \$1,000,000
A	OTHER					

DESCRIPTION OF OPERATIONS/LOCATIONS/VEHICLES/RESTRICTIONS/SPECIAL ITEMS

CERTIFICATE HOLDER:

CITY OF OXNARD RISK MANAGER 300 WEST THIRD STREET OXNARD, CA 93030

CANCELLATION

SHOULD ANY OF THE ABOVE DESCRIBED POLICIES BE CANCELED BEFORE THE EXPIRATION DATE THEREOF, THE ISSUING COMPANY WILL ENDEAVOR TO MAIL 30. DAYS WRITTEN NOTICE TO THE CERTIFICATE HOLDER NAMED TO THE LEFT, BUT FAILURE TO MAIL SUCH NOTICE SHALL IMPOSE NO OBLIGATION OR LIABILITY OF ANY KIND UPON THE COMPANY, ITS AGENTS OR REPRESENTATIVES.

AUTHORIZED REPRESENTATIVE

GENERAL LIABILITY SPE	CIAL ENDOE	CEMENT		SUBMIT IN	DUPLICATE
FOR THE CITY OF OXNARD (th		SCIVICIVI		ENDORSEMENT NO.	ISSUE DATE (MM/DD/YY)
PRODUCER		Policy Policy	nce Company: No.: Period: (from) ADJUSTMENT EXPENSE	(to) I Included in Limits I In Addition to Limits	
Telephone:		☐ Deductible			
NAMED INSURED		with an Aggre coverage.	egate of \$ applies Per Occurrence	to Claim (w	rhich)
		named insure	BILITY. This insurance pertained under all written agreements asse only the following specific agreements:	and permits in force with t	he City unless checked here
TYPE OF INSURANCE					
GENERAL LIABILITY COMMERCIAL GENERAL LIABILITY COMPREHENSIVE GENERAL LIABILITY OWNERS & CONTRACTORS PROTECTIVE	☐ Claims Made Retroactive Date ☐ Occurrence		OTHER PROVIS	IONS	
COVERAGES	LIABILITY LIMITS II EACH OCCURRENCE	AGGREGATE			
☐ GENERAL ☐ PRODUCTS/COMPLETED OPERATIONS ☐ PERSONAL & ADVERTISING INJURY ☐ FIRE DAMAGE ☐ ☐ ☐ ☐ ☐ ☐ ☐ ☐ ☐ ☐ ☐ ☐ ☐ ☐ ☐ ☐ ☐ ☐ ☐	ows: s, employees and volunte the named insured.	eers are included as	Address: Telephone: () olicy to which this endorsement insureds with regard to liability	nt is attached or any end y and defense of suits a	dorsement now or hereafter arising from the operations,
the City; or (c) premises leased by the named insu- employees or volunteers; or stand in an unbroker insurance maintained by the City, its officers, agents 3. SEVERABILITY OF INTEREST. This	ured from the City, the in n chain of coverage exc s, employees or voluntee insurance applies sepa	surance afforded by cess of the named in rs shall be in excess rately to each insur	this policy shall be primary in insured=s scheduled underlyi of this insurance and shall no ed against whom claim is m	nsurance as respects the ng primary coverage. It contribute with it. ade or suit is brought	ne City, its officers, agents, In either event, any other except with respect to the
company=s limits of liability. The inclusion of any prot so included.	person or organization as	s an insured shall no	it affect any right which such	person or organization v	vould have as a claimant if
CANCELLATION NOTICE. With respect (30) days prior written notice by receipted delivery hrong provisions REGARDING THE INSU	as been given to the City	<i>'</i> .		,	·
affect coverage provided to the City, its officers, age	ents, employees or volunt	eers.	reporting provisions of the pol	icy of breaches of violat	ions of warranties shall not
6. SCOPE OF COVERAGE. This policy, if					
a. Insurance Services Office Comme b. If excess, affords coverage which	•	•			
Except as stated above nothing herein shall be hel attached.		•		clusions of the policy to	which this endorsement is
ENDORSEMENT HOLDER					
CERTIFICATE HOLDER: CITY OF OXNARD RISK MANAGER 300 WEST THIRD STREET		☐ Broker/Ago		rint/type name), warran	t that I have authority to re hereon do so bind this
OXNARD, CA 93030		Signature			
			(original si	gnature required)	
		Telephone: ()	Date Signed	

Rev. 1/23

AUTOMOBILE LIABILITY SPECIAL EN		MENT	SUBMIT IN	I DUPLICATE			
FOR THE CITY OF OXNARD (the ACity@)	IDOKSEI	MICINI	ENDORSEMENT NO.	ISSUE DATE (MM/DD/YY)			
PRODUCER	POLICY INFORMATION: Insurance Company: Policy No.: Policy Period: (from) (to) LOSS ADJUSTMENT EXPENSE Included in Limits						
Telephone: NAMED INSURED	with an Aggre	Self-Insured Retention gate of \$ applies Per Occurrence	to	rhich)			
	APPLICABILITY. This insurance pertains to the operations, products and/or tena the named insured under all written agreements and permits in force with the City checked here in which case only the following specific agreements and permits w City are covered: CITY AGREEMENTS/PERMITS						
TYPE OF INSURANCE		OTHER PROVI	SIONS				
☐ COMMERCIAL AUTO POLICY ☐ BUSINESS AUTO POLICY ☐ OTHER							
LIMIT OF LIABILITY		CLAIMS: Underwriter=s r	epresentative for claims	pursuant to this insurance.			
\$ per accident, for bodily injury and property damage.		Name: Address: Telephone:()					
In consideration of the premium charged and notwithstanding any inconsistent hereafter attached thereto, insurance company agrees as follows:	nt statement in th	e policy to which this endor	sement is attached or	any endorsement now or			
INSURED. The City, its officers, agents, volunteers and employees products and activities performed by or on behalf of the named insured.	are included as ir	nsureds with regard to liability	and defense of suits a	rising from the operations,			
2. CONTRIBUTION NOT REQUIRED. As respects: (a) work performed the City; or (c) premises leased by the named insured from the City, the insural employees or volunteers; or stand in an unbroken chain of coverage excess insurance maintained by the City, its officers, agents, employees or volunteers standard st	nce afforded by to the named in hall be in excess of the cach insured insured shall not the complete the comply with re-	his policy shall be primary in sured=s scheduled underlyir of this insurance and shall no d against whom claim is ma affect any right which such p shall not be canceled, or ma	surance as respects the grimary coverage. It contribute with it. It does not suit is brought erson or organization was terially reduced in coverage.	e City, its officers, agents, In either event, any other except with respect to the rould have as a claimant if trage or limits except after			
6. SCOPE OF COVERAGE. This policy, if primary, affords coverage at	t least as broad as						
a. Insurance Services Office Automobile Liability Coverage, "occub. If excess, affords coverage which is at least as broad as the pri			ng section (1).				
Except as stated above nothing herein shall be held to waive, alter or extend a attached.	ny of the limits, co	onditions, agreements or exc	lusions of the policy to	which this endorsement is			
ENDORSEMENT HOLDER							
CERTIFICATE HOLDER: CITY OF OXNARD RISK MANAGER 300 WEST THIRD STREET OXNARD, CA 93030	☐ Broker/Ager	(pr mentioned insurance compa s endorsement.	int/type name), warran any and by my signatu gnature required)	t that I have authority to			
	Telephone: (Date Signed				

Rev. 1/23

MEMO



TO: Fire Flow Contractors

FROM: Stephen McNaughten, Fire Marshal

Edward Cruz, PE, Fire Plans Examiner II Tai P. Chau, PE, Supervising Civil Engineer

SUBJECT: Fire Flow Test Mandate – Two Flow Hydrants Minimum

The City's Water System provides water services for the majority of the City of Oxnard. The services include fire water supply to buildings and fire hydrants.

- Per the 2019 California Fire Code and National Fire Protection Association (NFPA), **Fire Flow** is the flow rate of the water supply, measured at 20 psi residual pressure, that is available for fire-fighting.
- NFPA 291 provides guidance on fire flow tests to determine the relative fire service water supply from hydrants and to ensure adequate fire flows are available at the 20 psi residual pressure.
- To obtain satisfactory test results of the calculation of expected flows at 20 psi, NFPA
 291 requires that <u>sufficient discharge should be achieved to cause a drop in pressure at
 the residual hydrant of at least 25 percent</u> or to flow the total demand necessary for firefighting purposes.

Based on the behavior of the City's water system, each fire flow test **shall** involve a minimum of two (2) flow hydrants. The Fire Department reserves the right to require additional flow hydrants. Upon completion of a flow test, contractor must submit the test results to the City under the "**Fire Flow Worksheet Submittal**" at: https://www.oxnard.org/fire-prevention/

Attachments:

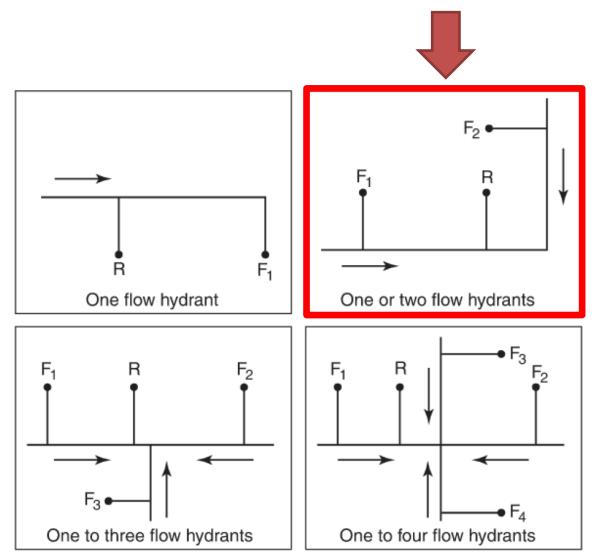
- 1. Test Layout for Hydrants per NFPA 291
- 2. City of Oxnard Fire Flow Test Data Sheet

Fire Flow Test Instructions

- 1) C16 or Civil Company to obtain a fire flow test permit with two flowing hydrants.
- 2) Flowing two hydrants is required by the City of Oxnard based on <u>Fire Code</u>: Flow enough hydrants to drop 25% in pressure <u>or</u> flow multiple hydrants to get greater flow closest to the required fire flow.
- 3) The permit shall have <u>a map</u> identifying the two (2) flowing hydrants and one (1) static/residual hydrant. The static/residual hydrant is usually in the middle.
- 4) Flow shall be out of <u>2.5-in nozzles</u> unless approved otherwise by the Fire Department.
- 5) City Inspector will <u>notify</u> Fire Department and Water Division Staff when and where a fire flow will occur 48 hours in advance.
- 6) City Inspector will proctor the test with Water Division and Fire Department Staff.
- 7) Inspector is to note down Hydrants, Static, Pitot, and Residual Pressures on the permit card.
- 8) Fire Flow test <u>results with a map</u> shall be submitted to the City Inspector. City Inspector then shares the results via email with the City Engineer & Fire Department (Tai & Edward).
- 9) The City Engineer/Fire Department will approve the results via email, and the City Inspector can direct the contractor to upload the results to: https://docs.google.com/forms/d/e/1FAIpQLSfOz8oVyWFQTjn8GoTtY22T79i-3fy300uclr64S7CdNRFhnA/viewform
- 10) City Inspector to facilitate the permit card with pressure readings and update the info into THE.
- 11) City Engineer/Fire Department Staff to upload the final results to GIS.

Attachments:

- 1. Fire Flow Memo
- 2. Sample Fire Flow Card



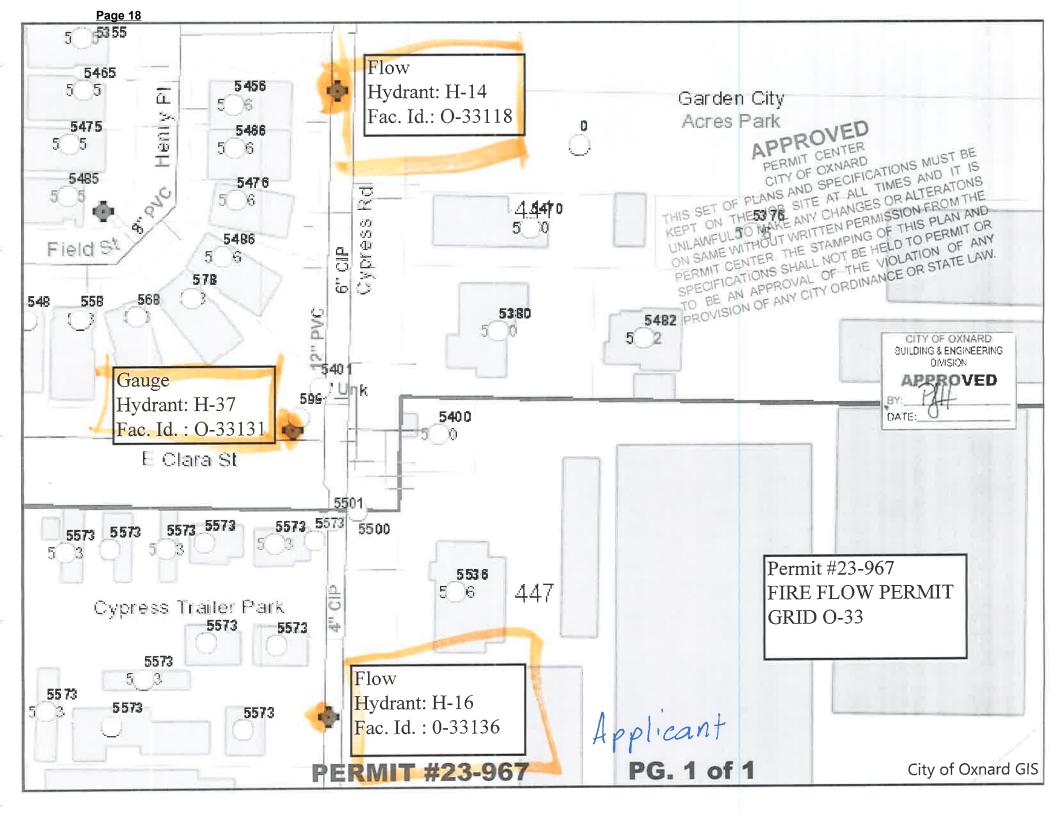
Arrows indicate direction of flow: R - residual hydrant; F - flow hydrant

FIGURE 4.3.4 Suggested Test Layout for Hydrants.

PERMI		CITY OF OXNARD RETURN COMPLETED FORM TO NOTE: THIS FORM MUST BE SIG (I.E., RCE OR C-16 CONTRACTOR	O: BUILDING SNED BY THE	AND EN	IGINEERIN	NG DIV	NAL		214 S. (NG AND E	NGINEERIN 30	G DIVISION
PROJEC					_ ADDRE	SS:						
DEVELO NSPECT			 OBSERV	/EDC:					FIRM:			
	ER/CONTRACTOR:	C16 or PE NAME	LIC NO./		C16	or PE			FIRIVI.			
FAX: PHONE:			_						-			
	,			TIME				PF	RESSURES (FLOW RATES (gpm)	
TEST NO.	LOCATION	DATE	TIME	DAY	С	DIA. (IN)	STATIC	PITOT	RESID- UAL	OBSER- VED	ACTUAL AT 20 psi	
***************************************	Static/Residual Hydrant (Usua	ally in the middle)						#		#		
	Flow Hydrant #1					0.9		#	#	#	Flow 1	Q20 flow 1
	Flow Hydrant #2					0.9		#	#	#	Flow 2	Q20 flow 2
										Total	020 Flow =	
Q in gpr where c = d = p =	nula used to compute the discharge, m from these measurements is: Q=29.83cd²(p)¹\² is the coefficient of discharge the diameter of the outlet in inches the velocity pressure in psi.	Outlet square and projecting into barrel	and round	nooth	compute residual pressure $\mathbf{Q_r} = \mathbf{Q_f} \ \mathbf{X}$ $\mathbf{Q_r} = \text{flow } \mathbf{Q_f} = \text{flow } \mathbf{Q_f}$	the disc pressure drop is $\frac{H_r^{0.54}}{H_f^{0.54}}$	charge e or fo : e at de		ecified red ual pressure		Stamp (C16 or P	E)
coefficie	a "c" of 0.95 is suggested unless the int of the tube is known. G & CALCULATION CHECKED AND C	c = 0.70 c = 0.80	c = 0.90	DATE	H _r = press H _f = press				ual pressure		SEAL	

G:\FORMS\Civil Forms\Fire Flow Test Worksheet 11-25-09.xls

Rev: 11/25/09



PERMIT NO.	1	CITY OF ETURN COMPLET NOTE: THIS FORM (I.E., RCE OR C-16	MUST BE SIGNE	BUILDING .	AND EN	IGINEERI ERED PRO	NG DI\ FESSIC	NAL		214 S. (NG AND E C STREET D, CA 9303	NGINEERING 30	DIVISION
_OCATIONS OF HYDRANTS	:												
PROJECT:						ADDRE	ESS:						
DEVELOPER:				_									
NSPECTOR:				_OBSERVE	ERS:					FIRM:			
ENGINEER/CONTRACTOR:				_LIC NO./T	YPE:					_			
FAX:													
PHONE:													
					TIME				Pl	RESSURES (osi)	FLOW RATES	(gpm)
TEST NO. L	OCATION			DATE	TIME	DAY	С	DIA. (IN)	STATIC	PITOT	RESID- UAL	OBSER- VED	ACTUAL
NO. L	DCATION			DATE	IIIVIE	DAT		(IN)	STATIC	PIIOI	UAL	VED	AT 20 psi
The formula used to compute Q in gpm from these measu Q=29.83cd ² (p) where	rements is:		3			compute	the dis	scharge re or fo	enerally u at the sp r any desi	ecified			
c = is the coefficient of	discharge		<u> </u>			$Q_r = Q_f x$	H. ^{0.54}	1					
\mathbf{d} = the diameter of the	•					11 A	H _f ^{0.54}	ī					
p = the velocity pressur		Outlet square	Outlet square	Outlet smo	ooth		1						
		and projecting	and sharp	and round	led				sired resid	ual pressure			
If flow tubes (stream straight	·	into barrel c = 0.70	c = 0.80	c = 0.90		$Q_f = flow$	-		oired resid	ual pressure			
utilized a "c" of 0.95 is sugge coefficient of the tube is known		6 – 0.70	U = 0.00	c = 0.90		$\mathbf{H_f} = \text{pres}$ $\mathbf{H_f} = \text{pres}$				ual pressure			
TESTING & CALCULATION	CHECKED AND CF	ERTIFIED			DATE	_						SEAL	
:\FORMS\Civil Forms\Fire Flow Test Worksheet 11-2													Rev: 11/25/09

CHECKLIST FOR WELL / BOREHOLE PERMIT APPLICATIONS

COMMUNITY DEVELOPMENT DEPARTMENT City of Oxnard Please check the boxes that correspond to the items you are submitting

1.	Signed and completed City of Oxnard Well Permit Application
cro Plo	Plot plan showing site address, exact location of well(s) / borehole(s), and proposed oss section of well(s) / borehole(s). If required, include approved traffic control plan. ot plan must be a single line drawing in black and white. Grayscale and photographs e not acceptable.
3.	Completed City of Oxnard Well Driller's Registration form
4.	Copy of well driller's City of Oxnard Business license
со	If drillers insurance has not been reviewed and approved within the last year, send a py of driller's certificate of insurance to Carmen.RamirezHR@Oxnard.org. Once proved, provide evidence of approval.
6.	Completed Well Inspector's Registration form
7.	Copy of well inspector's professional license
las	If permittee's / consultant's insurance has not been reviewed and approved within the st year, send a copy of permittee's / consultants certificate of insurance to armen.RamirezHR@oxnard.org. Once approved, provide evidence of approval.
	After the destruction of wells, provide copies of all well logs and drilling information to e County of Ventura Water Shed Protection District, Ground Water Section.
	Each monitoring well in the right of way or on City property requires a \$3000 rformance bond. Bond worksheet is included in this packet.

Please send completed application packet to encroachmentpermits@oxnard.org for processing.

Applications can also be processed in person, at 214 S. C St, during counter hours. Counter hours are Mon-Thu 8am - 12pm and every other Friday 9am - 12pm.

For questions, contact us by email at encroachmentpermits@oxnard.org, in person during counter hours, or phone at (805) 385-7925.

OTY OF			' OF OXNARD REHOLE PE	RMIT APP	LICATION			
Processed			REET, OXNARD		LIOATION			
CALIFOR					PERMIT NO.			
NAME OF WELL OWNER		OWNER M	AILING ADDI	RESS (STR	EET. CITY. 2	ZIP)		
					, •, -	- /		
OWNER TELEPHONE NUMBER		NAME OF	WELL DRILLI	-D	LICENSE N	ILIMDED		
OWNER TELEPHONE NOMBER		INAIVIE OF	WELL DRILL	=K	LICENSEIN	IUIVIDER		
()								
, —								
I hereby agree to comply with all regulations					•	•		
City of Oxnard Development Services Department	tment with a comp	olete and accura	ite log of the well.	Any modification	on of this permit	requires approval b	y the City Engir	neer.
Call (805) 385-7925.					Da	ate:		
Applicant's Signature x					Da	ite		
☐ Owner ☐ Driller ☐ Consu	tant (Firm & Ph	one No.)				_ ()		
Estimated Dates of Work: Start		Completion	١		Fa	ax ()		
	USE (Che	ck)	EQUIPMEN	T (Check)	WELL	PROPOSED C	ASING	
,	☐ Public ☐		Air Rotary		DEPTH	Steel		
•	☐ Agricultural		Mud Rotary			PVC		
_	LUFT Invest		Hollow Stem		Feet	Other		
J (1		Detect \square	Cable Tool			Diameter		
Borehole (No)	_ Otner		Other	Ш	WELLBORE	Wall or Gage		
Other]				Inches			
PROPOSED SEALING ZONES(S) SEALING	MATERIAL ((Check)			ATION OR SCI	REEN	
FromtoFt. with			onite Clay 🗆	From		to	Ft.	
FromtoFt. with	_ Cement Gro	ut 🗆 Cond	crete 🗆	From		to	Ft.	
FromtoFt. with	_ (10 Sack/Yd M		Sack/Yd Mix)	From		to	Ft.	
		LOCATION						
INDICATE BELOW THE EXACT LOCATION								JRSES,
DRAINAGE PATTERN, ROADS, EXISTING				OSAL SYSTEM	IS, INCLUDE D	IMENSIONS. LIST	ASSESSOR'S	
PARCEL NUMBER, THOMAS BROS. GUID	E NUMBER, STA	TE WELL NO. &	QUAD NO.					
SITE ADDRESS:								
SITE MAP ATTACHED								

STATE WELL NO._____

THOMAS BROS. GUIDE____

TEMPORARY TRAFFIC CONTROL CHECKLIST

Jurisdiction(s)			
Project name	 		
Project number			
Proposed work hours			
Type of work			
Work location(s)	 		
Posted speed limits			
	YES	NO	Comments
Does work require the use of k-rails or other barriers?			
Is pedestrian detour required?			
Road closure required?			
Is traffic control required to remain in place for 24 hours or more?			
Worksite within 250 feet of a signalized intersection?			
Will work require the closure of more than one lane on a <i>primary arterial</i> ?			
Work to potentially impact traffic signal detection?			
Does work require temporary speed limit reduction?			
Work to potentially impact school(s)?			
Will work potentially impact railroad?			
Is night work required to complete project?			
Will work impact an existing bus stop(s)?			
Will work potentially interrupt refuse collection?			
Is there potential that trucks will be routed off designated <u>truck routes</u> ?			



Transportation and Mobility Division Approvals

Every traffic control plan (TCP) is required to be submitted with a TCP checklist. If any checklist question requires a "Yes" answer, a site-specific traffic control plan with a PE stamp shall be submitted to trafficcontrol.review@oxnard.org. The PE stamp to be applied to the TCP after Transportation & Mobility staff review and deem the TCP ready for approval.

Work sites with checklist questions answering all "No" to be submitted to encroachmentpermits@oxnard.org. In lieu of a formal plan, a typical layout or application may be used, subject to the discretion of the City Traffic Engineer. Typical layout/application sheets are found in the latest editions of either the CA-MUTCD or CA Temporary Traffic Control Handbook.

Traffic approval is required prior to permit issuance.

Traffic Control Plan Requirements and Guidelines

- 1) All TCP submissions shall conform to the California Manual on Uniform Traffic Control Devices (CA-MUTCD) latest edition.
- **2)** All submissions to include the City's traffic control checklist with the following information:
 - a) Jurisdiction
 - **b)** Project name
 - c) Project number
 - d) Proposed work hours
 - e) Type of work
 - f) Work location(s)
 - g) Posted speed limits
 - h) All checklist questions answered
- 3) For multiple day projects on arterial roadways, contractor shall provide Changeable Message Boards (CMS) that inform the public of the project. Sign should be in place 10 calendar days in advance of start of work. Signs placed near residential areas shall be solar powered.
- 4) City's up-to-date traffic control general notes to be shown on the cover sheet.



- **5)** Plan should show the name, address, and telephone number of the individual or organization that prepared the traffic control plan.
- **6)** Plans shall be professionally prepared using industry standard drafting software, demonstrating traffic engineering standards and practice.
- 7) Text to read up or from the right.
- 8) Submission shall be in PDF file format.
- **9)** Plans to provide a proposed scope of the work as part of the TCP (e.g., trenching for conduit placement in street, pole replacement, etc.).
- **10)**Provide a view of the work area using a shaded area or hatch, work vehicle and equipment staging locations.
- **11)**Plans to state anticipated project duration and proposed work hours.
- 12) Cover sheet shall include a vicinity map.
- **13)**A north arrow shall be included on each sheet and be oriented either up or to the right.
- **14)**Provide a legend including all signs used in the plan with their codes and images.
- **15)** Include a graphic scale with text, preferably 1" = 40', 50' or 100'.
- **16)**Specify street geometry. (street dimensions & orientation)
- **17)**The location where the traffic controls are to be implemented. (address or a street location)
- **18)**Streets and proposed traffic control area must be labeled. Show all nearby streets with respective names to assure correct location.
- 19) Show all proposed parking restriction zones and signs when applicable.
- 20) Plan shall include existing conditions and modes of transportation including roadways, bike lanes, current striping, cross streets, bus stops, driveways, and intersection control. It is important that plans represent existing field conditions to reduce review comments/approval time-frames.
- **21)**Show posted speed limits.
- **22)**All areas impacted by the traffic control plan shall be shown.
- **23)**Clearly label taper dimensions, cone and sign spacing according to CA-MUTCD standards.



- **24)** In the vicinity of a school (elementary, middle or high school), contractor shall provide for traffic control that accommodates school-aged children walking or riding to and from school.
- **25)**Plan shall reflect working hours outside of school pickup and drop off times to the greatest extent possible. Schedules that take advantage of school closure dates are preferred.
- **26)**Proposed days and hours of TCP shall be included and whether a daily breakdown and set up is needed. Indicate if proposed TCP is to be set up for 24 hours.
- **27)**Phased work should be clearly indicated including proposed times, days and duration.
- **28)**If pedestrians will walk near work area that includes excavation, temporary fencing may be required.
- **29)**Directional or full closures of roadways are not desirable and should be avoided whenever possible.
- **30)**When work impacts crosswalks, there should be no more than one crosswalk closed at a time.
- **31)**A clearance of five (5) feet shall be maintained between any open excavation and any adjacent travel lane. The dimensions shall be clearly shown on the plans.
- **32)**For locations with a posted speed limit of 45 MPH and greater, double base delineators shall be used.
- **33)**In the event of windy weather, barricades and signage to be held in place by using sand bags or other means.
- **34)**Detour vicinity map with standard signs shall be shown when applicable.
- **35)**Lane closures spanning several blocks should include appropriate signage after each intersection as necessary.
- **36)**Open excavation shall include OPEN TRENCH (C27(CA)) signs. When applicable, steel plates shall be placed so that they are not moved by passing vehicles. W8-24 "STEEL PLATE AHEAD" signs shall be placed approaching steel plates. Plates shall be slip resistant and not have any gaps that may trap a bicyclist wheel.



37)Plans that require traffic signal modifications shall be indicated on each page where signal is to be modified with the following note:

TRAFFIC SIGNAL MODIFICATION:

CONTACT TRAFFIC ENGINEERING AT (805) 385-7871 A MINIMUM OF 3 BUSINESS DAYS PRIOR TO ANY TRAFFIC SIGNAL MODIFICATION NEEDED TO ACCOMMODATE THIS TEMPORARY TRAFFIC CONTROL PLAN.

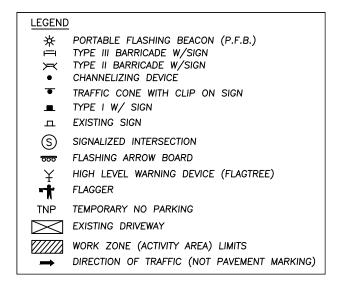
38)In the event that traffic loops are damaged during proposed work, place stamp shown below on each respective page.

DAMAGED TRAFFIC LOOPS:

TRAFFIC SIGNAL DETECTION SHALL NOT BE DISRUPTED BY THE PROPOSED WORK. IF INGROUND LOOPS MAY BE DAMAGED AS A RESULT OF PROPOSED CONSTRUCTION, THE CONTRACTOR SHALL ARRANGE FOR THE INSTALLATION OF TEMPORARY VIDEO SIGNAL DETECTION IN ADVANCE OF NEED AT THE DISCRETION OF THE CITY TRAFFIC ENGINEER.



39) Include a legend describing the symbols included on the TCP. (Example below)



40)Plans that require flaggers for pedestrians shall add the following note: FLAGGERS ARE REQUIRED TO GUIDE PEDESTRIANS THROUGH THE WORK AREA. (SEE PED NOTES)

PEDESTRIAN CONTROL NOTES:

A DEDICATED INDIVIDUAL(S) WILL HAVE THE RESPONSIBILITY OF ESCORTING PEDESTRIANS THROUGH THE WORK AREA GIVEN THE FOLLOWING CONSIDERATIONS:

- 1. PEDESTRIANS SHOULD NOT BE LED INTO CONFLICT WITH WORK SITE VEHICLES, EQUIPMENT, OPERATIONS AND MAINLINE TRAFFIC MOVING THROUGH OR AROUND THE WORK ZONE.
- 2. PROVIDE PEDESTRIANS WITH A SAFE, CONVENIENT AND ACCESSIBLE PATH OF TRAVEL THAT REPLICATES, TO THE GREATEST EXTENT POSSIBLE, THE EXISTING CONDITIONS.



TEMPORARY TRAFFIC CONTROL GENERAL NOTES

- 1. It is the responsibility of the contractor to install the traffic control devices as shown hereon, as well as any additional traffic control devices as may be required to ensure the safe movement of traffic and pedestrians through or around the work zone, and provide maximum protection and safety to construction workers.
- 2. All traffic control devices and their placement shall conform to the requirements of the California Manual on Uniform Traffic Control Devices (CA-MUTCD), latest edition.
- **3.** Field changes, other than minor adjustments approved by the City's Inspector or authorized agent, must be authorized in writing by the City of Oxnard Public Works Director or City Traffic Engineer and Engineer of Record.
- **4.** Plan implementation and device placement shall be performed by trained personnel.
- All flaggers shall be certified as required by California Occupational Safety and Health Act (Cal OSHA).
- **6.** Traffic control devices must be monitored and maintained by the contractor at all times.
- **7.** Temporary no parking signs must be placed 72 hours in advance of scheduled restriction.
- 8. Contractor shall maintain access to all driveways, residences and businesses at all times unless otherwise noted. Contractor shall notify all affected residences and businesses three (3) business days in advance prior to closure of a driveway or access.
- **9.** Contractor shall notify construction services at (805) 797-3071 and the City Inspector shown on the Inspector's stamp on the approved TCP two (2) business days prior to the start of work.
- 10. All traffic control devices shall be removed at the end of the working day. Working hours authorized by the City of Oxnard shall not be modified, unless otherwise approved. Violations may result in a stop work notice issued by the City Inspector.
- **11.** When night work is authorized, traffic control devices to remain in place overnight shall be lighted.
- **12.** Traffic control devices shall not be placed on private property, unless otherwise approved.
- 13. Contractor and Project Manager (PM) shall contact Gold Coast Transit at least three (3) business days before any work near a bus stop or the Oxnard Transportation Center (OTC).
- **14.** If work interferes with normal driveway operation, flaggers shall be used to assist vehicles entering and exiting.
- **15.** If pedestrian detour is infeasible or too excessive, a flagger shall be used to guide pedestrians around work area.
- **16.** If work interferes with normal intersection operations, flaggers shall be used to assist vehicles and/or pedestrians.

